# Land & Water

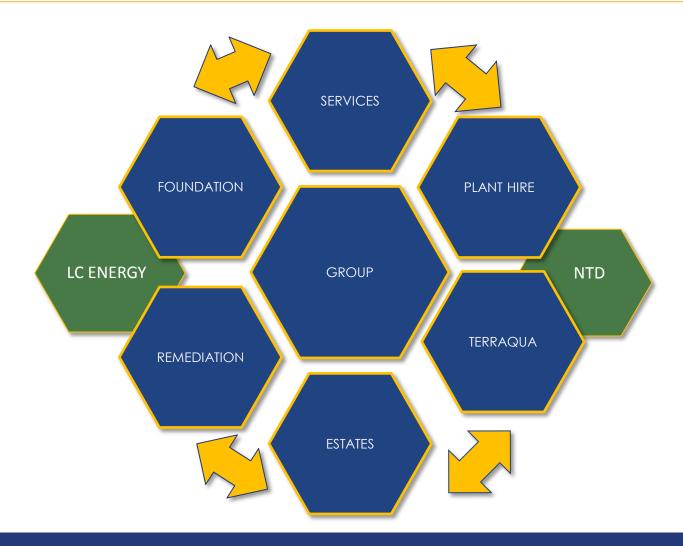
Innovation. Inspiration. Results

Rainham Marshes Habitat Creation Scheme – How Stakeholder Engagement has help shape the vision and deliver results.

James Maclean ; CEO Land & Water Group



## How we do that | end to end group



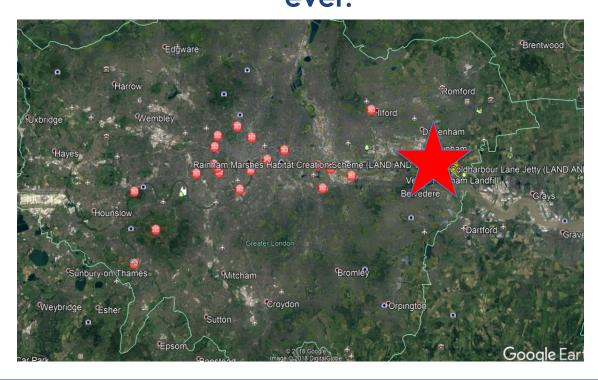


## Rainham Marshes Lagoons

Location, Location, Location.

✤ A brief History.

## \*London's largest habitat creation scheme ever.





## Rainham Marshes

#### ♦ THE NEED –

- Commercial Disposal ; the next stop is Peterborough!
- (Courtesy of the landfill Directive!)
  - ✓ 180 lorry miles <u>saved on every load!</u>
  - ✓ 7200 lorry miles per day (7 days per week)
  - ✓ 6,000,000 tonnes/18.5t/load; 325,000 loads
  - ✓ <u>58.5million miles saved!!</u>

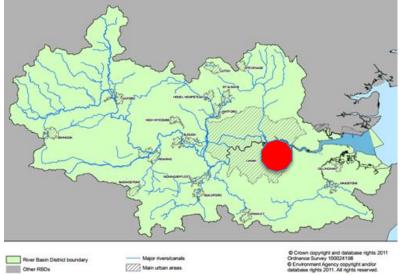


- ◆PLA Statutory obligation to provide disposal facilities.
- \*Natural England; Maintain the status of the SSSI.
- **\* RSPB**; Maintain and promote endangered species (Marsh Harrier).
- Havering Borough Council & Mayoral Office; The Wildspace Project



#### Early Involvement; Starting with the end in mind

- ✤2013 Options appraisal.
- ✤2015 Tender Process.
- Mid Tender; deep analysis; (enabling act research, and dialogue with Veolia Plc unlocked highway potential).



- "Value added offer" to unlock the site. Via Land and Water (\*No pun intended!).
- ✤ Operating license agreement late 2015.



## Engage With Stakeholders

- Round table Brainstorm; "What do we all need from this site" Identified key drivers;
  - Failing SSSI. (driver for action)
  - Visiting European Protected Species. (= operational constraint and a lever for change)
  - Non-Compliant Environmental Permit. (= delay risk)
  - No agreed restoration plan. ( = opportunity)
  - Veolia facility due to close. (= road capacity, and future waste streams?)
- Changes perceptions.....

## End result; Stakeholders desire action from a listening ear!



## Optimise the use of the asset

- Survey and check pipeline connections. 2016 (\*start operations under "old permit" with CQA for enabling works).
- Secure planning for use of the highway for dredged materials. 2017
- Secure jetty for dry cargo handling (inc private road access agreement). 31.12.17!!
- Obtain planning for jetty use and marine logistics. 21.01.18!!
- Obtain planning for the habitat restoration. Aug 2018
- Obtain "Recovery Permit" for closure plan. November 2018
- Renegotiate length of terms with PLA. 2018



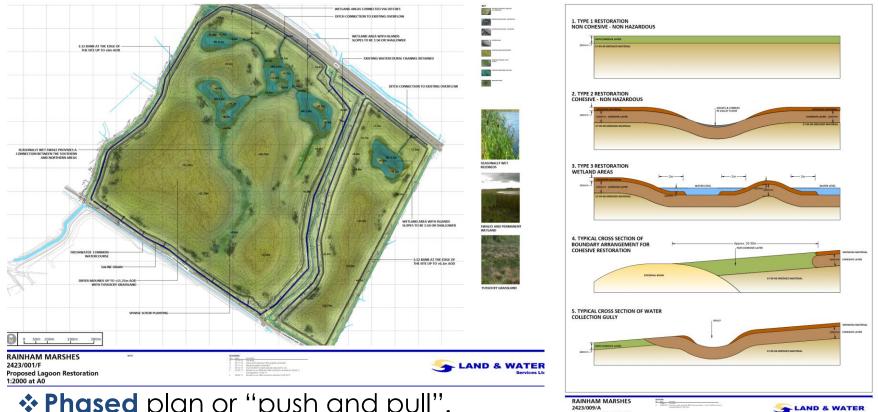


## Develop the Consents

- **\* RSPB On board**
- Natural England On Board
- PLA On Board
- Transport for London On Board
- Havering Borough Council On Board (after understanding!)
- Environment Agency ALL STOP!
- □ Two years of debate 2015 early 2018
- Legal wrangles PLA/EA.
- Detailed discussions with local officers to support National Permitting Team.
- End result; Recovery Permit modification to full Non-Haz landfill compliance (noise, gas, water, ecology, air and lining).



### Operate the site and communicate!



Typical sections DRAFT NTS at A3

- Phased plan or "push and pull".
- Continual RSPB, Natural England and PLA Liaison.
- Strong collaboration with Veolia and key commercial neighbours.

